









# The Governorate of Akkar is located in the far North of Lebanon, covering an area of 788 km<sup>2</sup> or 7.5% of the total Lebanese territory







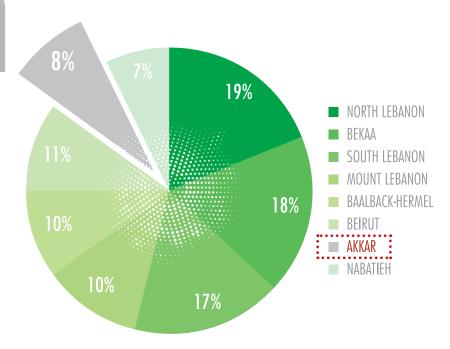
AKKAR TOTAL AREA SIZE = 788 KM<sup>2</sup>
7.5% OF TOTAL LEBANESE TERRITORY



# It has around 400,000 inhabitants and a population density of around 500 people/km<sup>2</sup> one of the lowest among all the Governorates in Lebanon

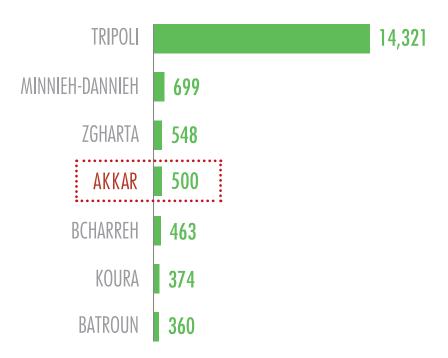
DISTRIBUTION OF POPULATION PER GOVERNORATE % | 2016

AKKAR TOTAL POPULATION = 389,899 POPULATION DENSITY = 494 PEOPLE/KM<sup>2</sup>



AKKAR TOTAL POPULATION = **389,899**POPULATION DENSITY = **494 PEOPLE/KM<sup>2</sup>** 

POPULATION DENSITY IN NORTH LEBANON & AKKAR (NUMBER OF PEOPLE/KM<sup>2</sup> I 2016)

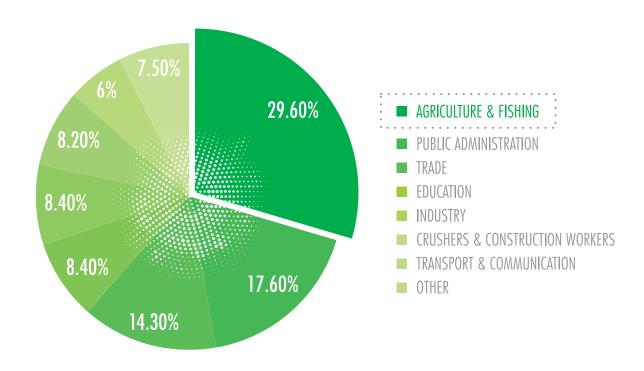




Source: UNHCR

# The economy of Akkar is mainly based on **agriculture and services sector** with 30% of the local labor force engaged in the Agriculture & Fishing sector





LABOR IN AGRICULTURE = **25,592** 



it has the highest unemployment rate in Lebanon estimated at 8.2% compared to a national average of 6.4%



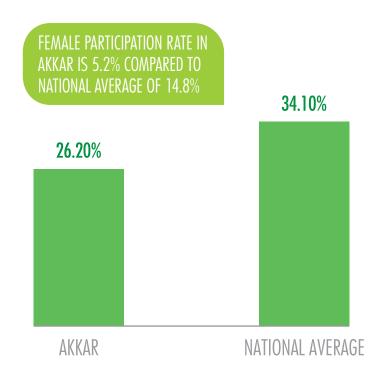


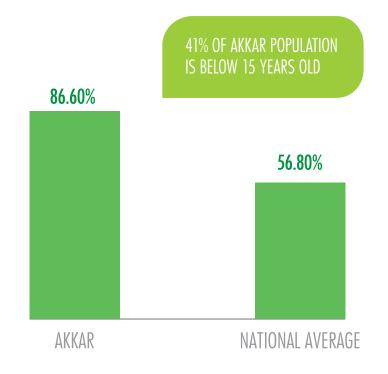


# The participation rate in the labor force in Akkar is low mainly due to weak female participation rate as well as due to the high age-dependency rate

LABOR FORCE PARTICIPATION RATE

AGE-ADEPENDENCY RATE











### The competitive advantages of the district will be assessed along 4 dimensions

#### DIMENSIONS FOR ASSESSING AKKAR

ACCESS TO RESOURCES

Existing Natural Resources
Economic Assets

**J**.

ACCESS TO HUMAN CAPITAL

Universities & Vocational Schools

ACCESS TO MARKETS

Infrastructure
Exports Performance

ACCESS TO FINANCE

**Accessibility Indicators** 

4.

2.



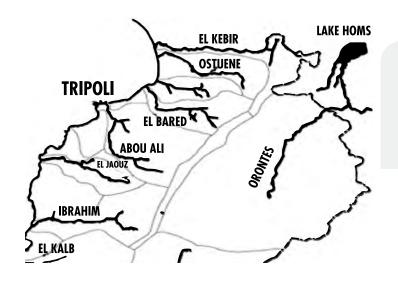
Akkar is the 2<sup>nd</sup> largest agricultural area in Lebanon after the Bekaa region due to its abundance in water resources and its fertile soil







#### MAJOR RIVERS IN AKKAR 2005



#### LIST OF RIVERS:

- EL KEBIR
- OSTUENE
- ARQUA
- EL BARED



River Basin Boundary

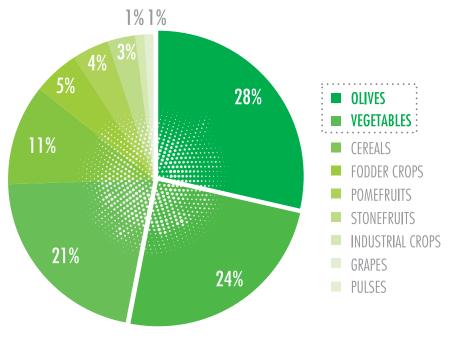
// International Border

10 0 10 Kilometers



# More than 50% of the cultivated land in Akkar is used for the agriculture of Olives and Vegetables

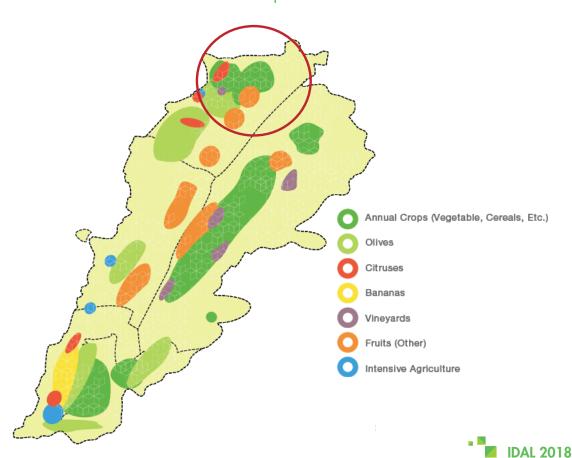




AKKAR'S CONTIRIBUTION TO TOTAL AGRICULTURE PRODUCTION= **14%** 

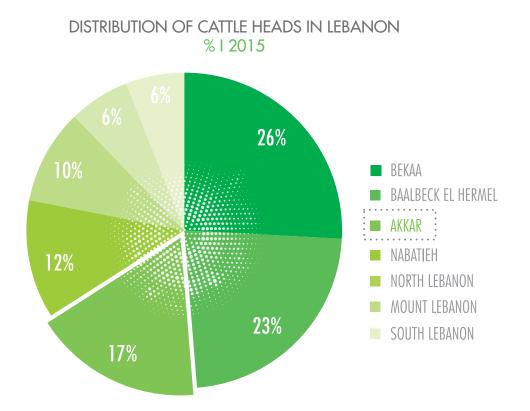
Source: Ministry of Agriculture





COMPETITIVE ADVANTA

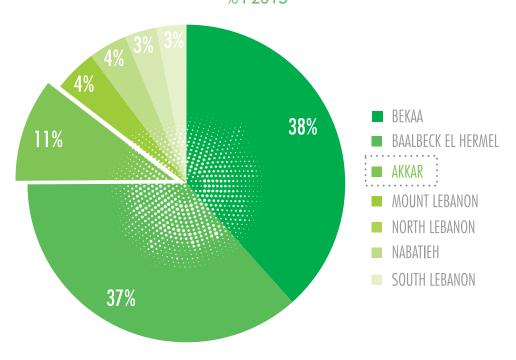
# Akkar also has a **rich livestock production** in particular for cattle accounting for **17%** of total cattle heads of the country



NUMBER OF CATTLE HEADS IN AKKAR = 16,013

Source: FAO, Agriculture in Lebanon: Facts and Figures, The Core Module of the Census of Agriculture 2010

## DISTRIBUTION OF SHEEP HEADS IN LEBANON % I 2015



Number of Sheep Heads in Akkar = **38,380** 



<sup>\*</sup> Latest available figures

Due to its high wind levels, Akkar is embarking on major wind farm investments led by the private sector



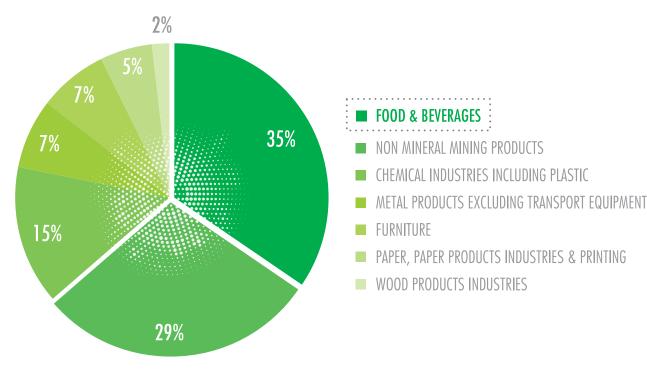


- In 2017, three wind farms in Akkar received a license from the Council of Ministers to produce electricity and sell it to the Government.
- The permits will be operated by Hawa Akkar, Sustainable Akkar, and Lebanon Wind Power, all private sector companies.
- This is the first Power Purchase Agreement (PPA) to be signed by the Lebanese Government since private power sale was sanctioned in 2002 by Law 462 and updated in 2010 by Law 288.
- The wind farms are expected to generate much needed valueadded jobs to the residents of the region.



35% of industrial companies are operating in the Agro-Food sector, followed by 30% in the non mineral mining products



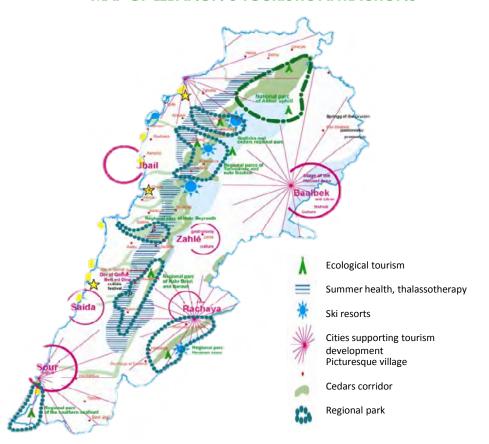






Akkar also offers endless opportunities of cultural and eco tourism activities mainly in Akkar Al Atika, winner of Lebanon's favorite village competition in 2016

#### MAP OF LEBANON'S TOURISTIC ATTRACTIONS



#### MAP OF AKKAR'S TOURISTIC ATTRACTIONS





TEMPLE



MOSQUE



WATERFALL



MUSEUM



CHURCH



PINE




CAVE



Akkar has more than 200 religious and eco-touristic attractions including the Iron Oaks forest, the largest in the Middle East

NON EXHAUSTIVE

#### TOURISTIC ATTRACTIONS IN AKKAR



#### NATURAL ATTRACTIONS

- The forest of the Iron Oaks (Akkar al Atika), the largest in the Middle East
- Qobayat's Scientific Permanent Museum for Animals, Birds and Butterflies
- Water mills in Andket
- Akkar Al Atika waterfalls, the highest in Akkar
- Ouyoun el Samak cascasde in safinet el Qaytaah

## RELIGIOUS ATTRACTIONS

- The Old Mamluk Mosque in Akkar al Atika
- Ghezarta Church in Akkar al Atika
- Saydet al Qalaat Church in Menjiz

- Old Mosque in al Bireh
- Deir Dalloum in Zouk Hadara
- Evangelical Church in Minyara

- CULTURAL ATTRACTIONS
- Old Souk in Halba
- The Citadel of Hosn Akkar
- Qobayat's Scientific Permanent Museum for Animals, Birds & Butterflies
- The historical silk factory in Andket
- Roman temples in Akroum

- Cemetries of al Salha, Akroum
- Old olive press with caves in Akroum
- Temples in Menjiz
- The old Serail in Burj
- Al Hosn citadel & Nebuchadnezzar in Kfarnoun
- Al Bireh heritage citadel



### 2. ACCESS TO MARKETS

In terms of access to markets, Akkar is located 40 mins away from the port of Tripoli, **Lebanon's 2nd biggest sea port...** 







### 2. ACCESS TO MARKETS

In addition, various infrastructure and logistics projects are planned in the near future aiming at enhancing the region's access to international markets

#### INFRASTRUCTURE & LOGISTICS PROJECTS IN NORTH LEBANON REGION

### RASHID KARAMI INTERNATIONAL FAIR

- Area of 1 million sqm (not fully operational)
- 5th among the largest exhibition centers in the world
- Includes an exhibition space,
   a guest house and a theatre with
   100 seat capacity

#### **QLAYAAT AIRPORT**

- Civil & military airport with a runway of 3km by 45m
- The plan is to activate the airport to accommodate commercial planes mainly low cost airlines and general cargo
- Capacity (per year): 1 million passenger and 200,000 tons of freight

# TRIPOLI SPECIAL ECONOMIC ZONE (TSEZ)

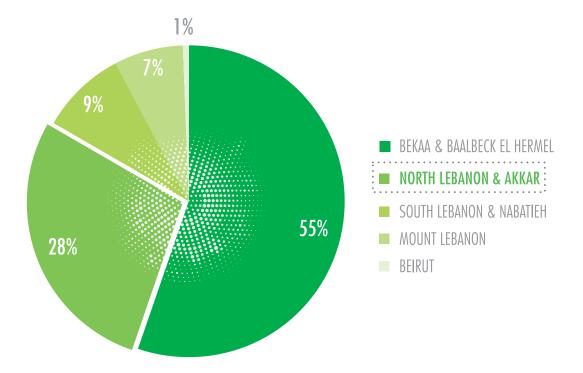
- Provides companies with fiscal, financial, as well as non-financial incentives.
- TSEZ was etablished in 2008 through law No 18 which created the framework for the zone and the authority that will regulate it.
- The zone is expected to become operational by 2020



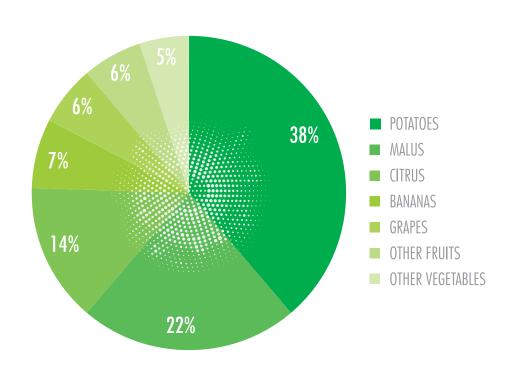
### 2. ACCESS TO MARKETS

The region is a major exporter of fruits and vegetables with 28% of total crops in Lebanon are being exported from North Lebanon & Akkar







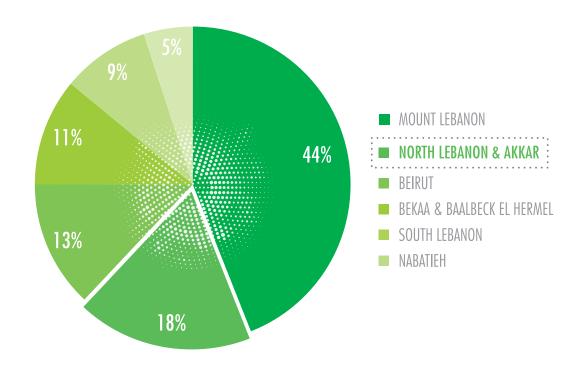




### 3. ACCESS TO HUMAN CAPITAL

18% of total Lebanese labor force is located in North Lebanon & Akkar, the second highest share in the country after Mount Lebanon



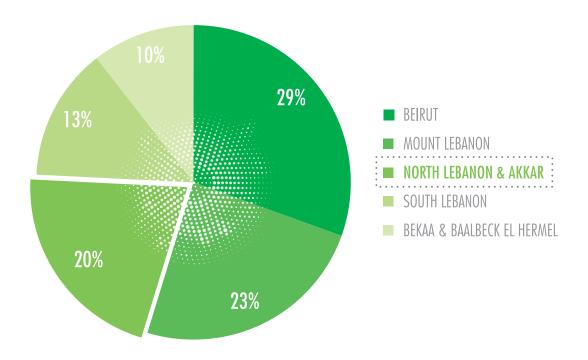




### 3. ACCESS TO HUMAN CAPITAL

Akkar region has access to **high-quality educational establishments** distributed in the North of the country





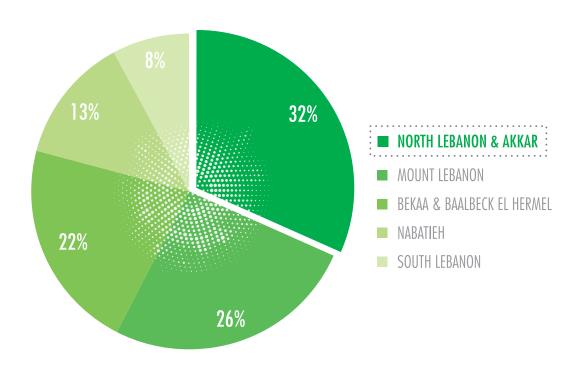


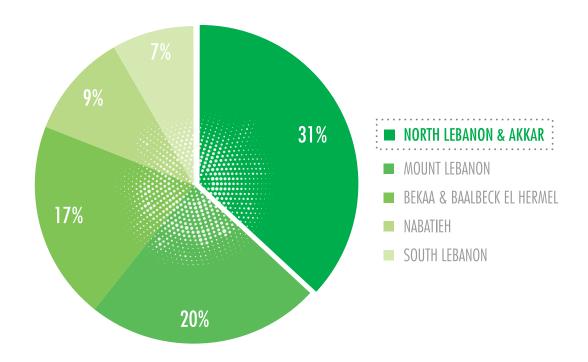
### 3. ACCESS TO HUMAN CAPITAL

The region is also home to the largest number of vocational and technical schools in the country with a share of 32%

DISTRIBUTION OF PUBLIC TECHNICAL SCHOOLS BY GOVERNORATE 2016-2017





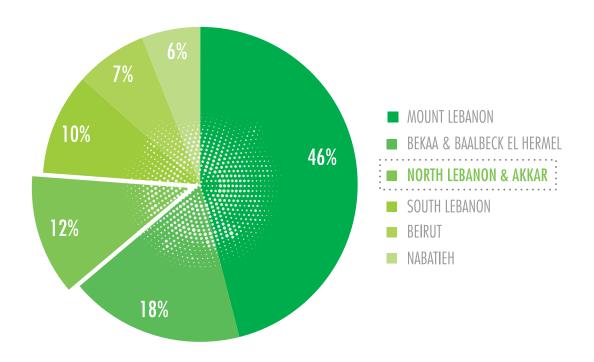




### 4. ACCESS TO FINANCE

Akkar is considerably better off in accessing finance than other regions in Lebanon with 12% of kafalat loans are provided to projects in Akkar and North Lebanon

DISTRIBUTION OF KAFALAT LOANS IN LEBANON % | 2017





### The competitive advantages of the district can be summarized as follow

#### **DIMENSIONS FOR RATING AKKAR**

# ACCESS TO RESOURCES

- Natural Resources: 4 rivers, high wind levels and fertile land on the coast
- **■** Economic activities:
- 35% of industrial firms operate in the Agro-food sector
- Rich livestock production with 17% of total cattle heads are located in Akkar

# **Z.** ACCESS TO MARKETS

- Infrastructure: access to the second largest seaport in addition to planned infrastructure and logistics projects to enhance access to international markets
- Exports: 28% of Lebanese fruits and Vegetables are exported from North Lebanon & Akkar

# **3.** ACCESS TO HUMAN CAPITAL

- Universities: 18 universities offering business and law, and engineering programs
- Technical & Vocational schools: 32% of public technical schools are offering vocational courses in North Lebanon and Akkar
- Labor pool: Around 30% of the local labor force is engaged in the Agriculture sector

# 4. ACCESS TO FINANCE

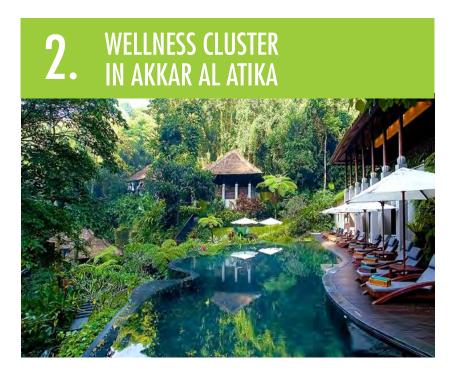
■ Financing: North Lebanon & Akkar is the third largest recipient of kafalat loans in Lebanon





Based on the comparative advantages of the Governorate, **IDAL** identified 2 main high-value clusters that can be strengthened to increase their competitiveness







# The Meat processing cluster will be developed based on the existing natural resources and economic strengths of Akkar





#### **STRENGTHS**

- Availability of agricultural land;
- Availability of more than 11,000 Cattle heads which constitutes 16% of total cattle heads in Lebanon;
- Ideal climate for livestock farming;
- Availability of agricultural labor pool: 30% of total labor force in Akkar is engaged in agriculture-related activities.

#### WEAKNESSES

- Modest economies of scale;
- Lack of automation & industrialization in the dairy and meat processing sector;
- Deficiency in export market knowledge: Exports of processed meat constitute less than 1% of total Lebanese exports.



# Various **upcoming opportunities** are expected to boost the meat processing sector in the governorate and make it more competitive





#### **OPPORTUNITIES**

- **Strong regional demand:** GGC countries imports 50,000 tons of processed meat products per year;
- The meat industry is focusing more on premium charcuterie & sausage lines which have an added functional benefits;
- Rising demand for high protein meat snacks with healthier ingredients.

#### RISKS

Issues in quality and standards and export restrictions;



The Cluster Development Strategy for the Meat Processing can create high value added jobs in Akkar and raise the competitiveness of the livestock industry

#### THE PROPOSED TRIPLE HELIX MODEL FOR CLUSTER DEVELOPMENT

# RESEARCH & DEVELOPMENT INSTITUTES

- INDUSTRIAL RESEARCH INSTITUTE
- LEBANESE UNIVERSITY IN NORTH LEBANON
- OTHER PRIVATE UNIVERSITIES IN NORTH LEBANON

#### **PRIVATE SECTOR**

- LIVESTOCK FARMERS
- FEEDING STATIONS
- MEAT PROCESSING FACTORIES
- DISTRIBUTORS
- EXPORTERS

#### GOVERNMENT



#### **SUPPORT INSTITUTIONS**











# As currently meat processing doesn't exist in Akkar region, IDAL will have to intensify its efforts to attract investors from the region and outside of it to **build this new cluster**

#### **EXAMPLE** MEAT PROCESSING CLUSTER\*\* - HIGH-LEVEL CONCEPT

PRODUCTION HOUSES With an area of 15 ha (150,000m2) and Include:

- Slaughterhouses
- Feedlots, Feed mills
- Sausage making and meat processing plants with a capacity of 65,000 tons/year (15,000 tons for local consumption and 50,000 tons for export\*\*\*
- Cold storage facilities
- Auxiliary facilities such as food packaging centers
- R&D Centers and Incubators (5 ha) to develop new highly productive breeds of livestock
- Vocational Education and Training (VET) at the following levels: industrial slaughter, food processing and sausage making And food safety

#### **SHOWROOM (2 HA)**

Includes around 9 wholesalers & food retailers in addition to agreements international distributors

#### MEAT PROCESSING CLUSTER - HIGH-LEVEL DESIGN CONCEPT



#### Note




<sup>\*</sup>This value was selected based on benchmarking meat processing clusters in other countries which have similar characteristics (cluster's specialization, size, and production capacity)

<sup>\*\*</sup>The estimated total investment for the cluster is around USD 150 million including cost of facilities construction, meat processing equipment, and cold storage facilities

<sup>\*\*\*</sup>The estimated production capacity is based on the Lebanese local consumption and GCC countries imports of processed meat products

# The region can also be recognized as a regional destination for the **Spa & Wellness services** given its secluded nature and stunning landscape...



#### **STRENGTHS**


- More than 100 natural reserves and sites
- A wealth of scenically undiscovered areas
- Availability of quiet environment for health and rehabilitation resorts
- Ideal Climate for outdoor activities (biking, caving, hiking and paragliding)
- Rich cultural heritage which is ideal for the spa and wellness sector
- Access to beach, mountain trail and countryside locations

#### WEAKNESSES

- Low skilled labor force in the tourism industry;
- Limited government support for the sector in the region
- Low quality of available hospitality units in Akkar,
- Shortage in branded hotels (boutique, 3 & 4 stars hotels), resorts and spa facilities in Akkar;



# ...If it is able to mitigate the risks and attract a high-quality hospitality brand that can become the anchor of the cluster



#### **OPPORTUNITIES**

- **Greater awareness and demand** for healthy eating, meditation yoga, detox programs and other wellness services;
- Medical tourists constitute 20% of the total number of patients in Lebanese hospitals;
- Local & regional demand for spa products created from natural resources.

#### RISKS

- Increased regional competition;
- Lack of uniform quality standards & controls;
- Security & violence from political conflicts.



# The Cluster Development Strategy for the Wellness sector will gather leaders in the tourism and wellness industry

#### THE PROPOSED TRIPLE HELIX MODEL FOR CLUSTER DEVELOPMENT

# RESEARCH & DEVELOPMENT INSTITUTES

- BALAMAND UNIVERSITY
- LEBANESE UNIVERSITY IN TRIPOLI
- OTHER PRIVATE UNIVERSITIES IN NORTH LEBANON

#### **PRIVATE SECTOR**

- BUNGALOWS & RESORTS OPERATORS;
- GYMS, SPA, YOGA & DETOX OPERATORS;
- TRAVEL AGENCIES & TOUR OPERATORS.

#### **GOVERNMENT**





#### **SUPPORT INSTITUTIONS**









# The **public private partnership** between the various actors of the cluster is expected to make it more effective and productive

#### THE TRIPLE HELIX MODEL FOR CLUSTER DEVELOPMENT

# RESEARCH & DEVELOPMENT INSTITUTES

### R&D centers can assist the cluster members by:

- Providing advice on new techniques of production and processing
- Accelerate innovation in the cluster and upgrade of quality of production

#### **PRIVATE SECTOR**

- Those private sector players are at the core of the cluster.
- Through membership and commitment to the cluster, they can upgrade the marketing channels of the cluster, the branding, and ensure the sustainability of the cluster initiative.

#### GOVERNMENT

### IDAL can assist the cluster members by:

- Accessing funding for member firms
- Providing incentives
- Coordinating with the various stakeholders of the cluster

#### SUPPORT INSTITUTIONS

Support institutions can assist the cluster members by:

- Technical know-how
- Training & networking events



### **CONTACT US**

INVESTMENT DEVELOPMENT AUTHORITY OF LEBANON





T +961 (1) 983306/7/8 F +961 (1) 983302



LAZARIEH TOWER, 4TH FLR, EMIR BECHIR STREET, RIAD EL-SOLH, BEIRUT, LEBANON P.O.BOX: 113-7251



invest@idal.com.lb export@idal.com.lb









investinlebanon.gov.lb